

TerraModeler New Features

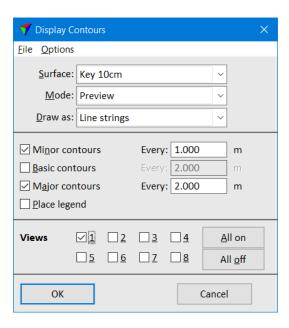
Arttu Soininen 12.03.2021



View Visibility with Preview Contours



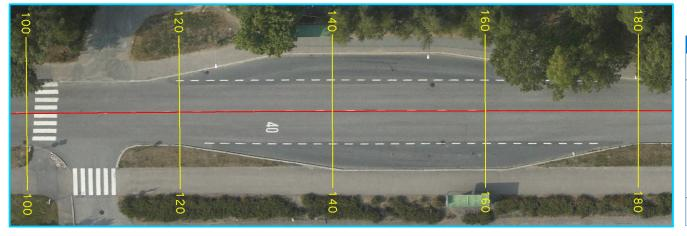
- Visibility of preview contours used to be based on level visibility
- View check boxes have replaced levels



Section Markers in Draw Alignment Sections

Draws markers at places where sections have been generated

7 Draw Sections Along Alignment	×
Alignment stations Start station: 0.000 End station: 383.948 Increasing	OK Cancel
Sections	Surfaces
Scale Horizontal 1: 500 Vertical 1: 100	Markers
Color: 0	



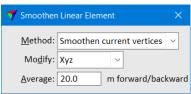
7 Alignment Section M	larkers X	
Section line: 20 0 0 0		
Draw station label at		
✓ Left end	At line end ~	
Center	Below line ~	
✓ Right end	At line end ~	
Font:	Engineering	
Size:	2.0 mm	
Color:	20	
ОК	Cancel	

Smoothen Linear Element



- Smoothens linear elements by modifying current vertices or by adding new vertices
- Use **Smoothen current vertices** when starting vector has many vertices with some noise in position
- Use **Add vertices** options when starting vector has sparse vertices with sharp turns





Red is original, yellow is **Add vertices by turn angle** result

InfraModel 4.0 Export



 File / Export / Triangle text file menu command in Surfaces window can write TIN model into InfraModel 4.0 format file

